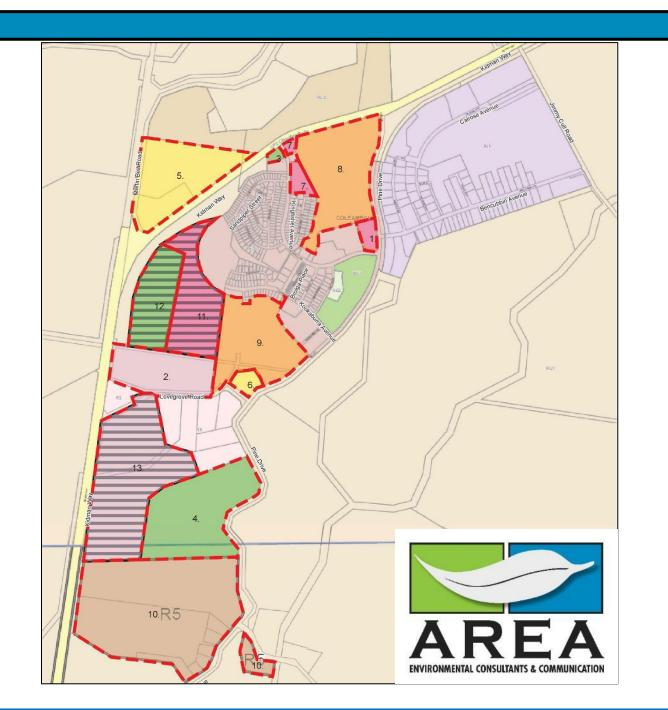
Murrumbidgee Land Use Strategy

Aboriginal Cultural Heritage Review Murrumbidgee LGA NSW Report to Murrumbidgee Shire

March 2021



ABN:29 616 529 867

Advanced Regional Environmental Assessments (AREA)

- Environmental impact assessment, auditing, and approvals High level preliminary environmental assessment (PEA) Review of environmental factors (REF) ~
- \checkmark
- ~
- ~ ~ Peer review

- Community engagement
 Biobanking and biodiversity offsetting assessments
 Aboriginal heritage assessments and community walkovers
 Landscape architecture and design

AREA Environmental Consultants & Communication acknowledge Traditional Owners of the country on which we work

Document Controls

Proponent	Murrumbidgee	Council					
Client	Murrumbidgee Council						
Project No / Purchase Order No	PO#33215						
AREA Job No.	QU-0454						
Document Description	Murrumbidgee	E Land Use Plan	Aboriginal Cultural Heritage Review				
Clients Representative Managing this Document	Kelly Tyson						
AREA Person(s) Managing	Nick Harrop						
this Document	Manager - He						
Cover image		zones for Colea					
Document Status	Version	Date	Action				
DRAFT (Internal document)	V1.0 V1.1	04/03/2021 04/03/2021	NH to AD AREA Internal Edit				
DRAFT (AREA / Client)	V2.0 V2.1 V2.2 V2.3		AREA to client Client Edits				
FINAL	V3.0 V3.1		Final Draft to Client				
Prepared For	Kelly Tyson Manager Planning and Environment Murrumbidgee Council T: 1300 MRMBGE (676243) E: kellyt@murrumbidgee.nsw.gov.au						
Prepared By	PO Box 96 Jerilderie NSW 2716 Nick Harrop – Heritage Manager AREA Environmental Consultants & Communication Pty Ltd 6 Belmore Street Dubbo NSW 2830 M 0405 793 146 E nick@areaenv.com.au ABN: 29 616 529 867						
COPYRIGHT © AREA Environmental Consultants & Communication Pty Ltd, 2021 and ©Murrumbidgee Council, 2021 All intellectual property and copyright reserved. Apart from any fair dealing for private study, research, criticism or review, as permitted under the <i>Copyright Act</i> 1968, no part of this report may be reproduced, transmitted, stored in a retrieval system or adapted in any form or by any means (electronic, mechanical, photocopying, recording or otherwise) without written permission. Enquiries would be addressed to AREA Environmental Consultants & Communication Pty Ltd.							



Executive Summary

AREA Environmental Consultants & Communication (AREA) was commissioned by Murrumbidgee Council to review their Draft Land Use Plan (the proposal) in the context of Aboriginal cultural heritage. The proposal includes the rezoning of areas covering the towns of Coleambally, Jerilderie and Darlington Point (the study area; LEP Sites) in the Murrumbidgee Local Government Area. This review aims to provide a general assessment of likely heritage constraints and recommendations within each zone.

The heritage potential for the study area is assessed at the desktop level only. The following methods have been used to gauge heritage potential:

- Databases have been searched for known recordings of Aboriginal heritage within the vicinity of the study area.
- A selection of previous archaeological work and literary sources have been reviewed to provide further context.
- Landscape factors have been taken into consideration to assess archaeological sensitivity and existing disturbances.

These methods have been used to formulate a predictive model for Aboriginal cultural heritage within the study area. A general assessment of heritage potential has been provided for each zone. Heritage potential has been taken into account to determine broad heritage recommendations for the proposed land use activities in each zone.

The regional archaeological context indicates a strong association between evidence of Aboriginal occupation and reliable water sources. This is typical of the archaeological record broadly, but there are some nuances in the Murrumbidgee region. Recorded sites are more likely near the junctions of major waterways with other waterways. They are also likely near ephemeral water courses, including relict water courses, drainage lines and depressions in the landscape.

Generally, the Coleambally study area has low archaeological potential due to its distance from reliable water. It is important to note that prior streams may be present within or nearby to the study area. One previously-recorded Aboriginal site is within the study area and three others are within 100m. All previously-recorded sites are culturally-modified trees. This site type is possible within the study area wherever there are remnant mature trees. There are low levels of existing disturbances in many of the LEP sites which increases the likelihood of remnant heritage.

Very few sites of Aboriginal heritage were recorded nearby to Jerilderie on the databases searched and there were none within two kilometres of the town. This may be a function of the low numbers and scale of existing heritage assessments. The proximity of the town to reliable water indicates that unrecorded heritage sites are very likely where historical disturbances are low. Many of the LEP sites have moderate to high levels of existing disturbances which reduces heritage potential. However, there are pockets of relatively undisturbed land in the study area that have high archaeological potential.

The Darlington Point study area includes 45 previously-recorded Aboriginal sites, 42 of which are culturally-modified trees. Much of the study area is adjacent or nearby to the Murrumbidgee River. On these bases alone, the study area generally has high Aboriginal heritage potential. However, there are portions of the study area that have high levels of disturbance and are distant from the Murrumbidgee River and other water sources.



Existing disturbances are variable in the Coleambally study area but the regional and local archaeological contexts indicate a low likelihood for sites of Aboriginal heritage even where disturbance is low. However, there are some recorded culturally-modified trees nearby to the study area. Any remnant mature vegetation should be inspected for possible cultural modification prior to clearance. Other site types are possible where disturbances are low. A site inspection for stone artefact sites, hearths or possible burials is generally recommended where existing disturbance is low.

It is generally recommended that any remnant mature trees be inspected for cultural modification prior to any development that may impact them. The Jerilderie study area includes LEP sites with moderate and high heritage potential nearby to Billabong Creek and where existing disturbance is low. These sites would likely require a survey to accompany any site-specific assessment.

Many of the LEP sites within the Darlington Point study area are nearby to the Murrumbidgee River and its tributaries. These sites would likely require a survey to accompany any site-specific assessment depending on existing levels of disturbance. It is generally recommended that any remnant mature trees be inspected for cultural modification prior to any development that may impact them.

Any proposed impacts to recorded Aboriginal heritage should be managed appropriately. The specific process would depend on the approval pathway of the development impacting a site or place. Whatever the process, consultation would be required with relevant Aboriginal community stakeholders and with the guidance of a heritage professional.



Table of Contents

Do	ocument	Controls	. i
Ex	ecutive S	Summary	ii
Fi	gures		v
Та	bles		v
1	Introdu	iction	1
	1.1	Background	1
	1.2	Proposal Description	2
	1.3	Review Structure	2
	1.4	Project personnel	2
2	Legisla	ative Context	4
	2.1	Relevant Legislation	4
	2.1.1	The Burra Charter (Australia ICOMOS 2013)	
	2.1.2 2.1.3	Environment Protection and Biodiversity Conservation Act 1999 (EPBC Act)	
	2.1.3	Environmental Planning and Assessment Act 1979 (EP&A Act) National Parks and Wildlife Act 1974 (NPW Act)	
	2.1.5	The Murrumbidgee LEP 2013 and Jerilderie LEP 2012	
	2.1.6	Code of Practice for Archaeological Investigation of Aboriginal Objects in NSW	
_	2.1.7	Guide to Investigating, Assessing and Reporting on Aboriginal Cultural Heritage in NSW	
3		cape features	6
	3.1	Overview	6
	3.2	Current Disturbance	8
	3.3	Landforms and Topography	8
	3.4	Waterways	8
	3.5	Geology and Soils	8
	3.6	Vegetation	8
	3.7	Climate	9
4	Archae	eological Context1	0
	4.1	Aboriginal Cultural Heritage 1	0
	4.1.1 4.1.2	Regional Archaeological Context	
5		inal Heritage Potential1	
	5.1	Overview1	
	5.2	Regional Predictive Model	
	5.3	0	
		Site-Specific Archaeological Potential	
	5.3.1 5.3.2	Coleambally	
	5.3.3	Darlington Point	
6	Manag	ement Recommendations2	2
	6.1	Overview	2



Appendix A: Database search results					
7 R	eferences	24			
6.5	General Management Measures				
6.4	Darlington Point Study Area				
6.3	Jerilderie Study Area				
6.2	Coleambally Study Area				

Figures

Figure 1-1: Location of the Townships Subject to the Proposal	. 1
Figure 1-2: Draft Land Use Plan for Coleambally (Source: Habitat Planning)	. 2
Figure 1-3: Draft Land Use Plan for Jerilderie (Source: Habitat Planning)	. 3
Figure 1-4: Draft Land Use Plan for Darlington Point (Source: Habitat Planning)	. 1
Figure 3-1: Overview of the Landscape of the Coleambally Study Area	. 6
Figure 3-2: Overview of the Landscape of the Jerilderie Study Area	.7
Figure 3-3: Overview of the Landscape of the Darlington Point Study Area	. 7
Figure 4-1: Previously-recorded sites within and nearby to the Coleambally study area	12
Figure 4-2: Previously-recorded sites within and nearby to the Jerilderie study area	13
Figure 4-3: Previously-recorded sites within and nearby to the Darlington Point study area	14

Tables

Table 1-1: Summary the project team's qualifications	3
Table 3-1: Summary climate data (red maximum, blue minimum values)	9
Table 4-1: Summary of database searches for Aboriginal Heritage in the Coleambally area	. 11
Table 4-2: Summary of database searches for Aboriginal Heritage in the Jerilderie area	. 13
Table 4-3: Summary of database searches for Aboriginal Heritage in the Darlington Point area	. 14
Table 5-1: Heritage potential in the Coleambally study area	. 17
Table 5-2: Heritage potential in the Jerilderie study area	. 18
Table 5-3: Heritage potential in the Darlington Point study area	. 19
Table 6-1: Summary of management suggestions for Jerilderie	. 22
Table 6-2: Summary of management suggestions for Darlington Point	. 23



Terms and acronyms used in this document

Acronym	Definition				
BOM	Bureau of Meteorology				
CMT	Culturally-Modified Tree				
DECCW	Department of Environment, Climate Change and Water				
DPIE	Department of Planning, Industry, and the Environment				
LEP	Local Environmental Plan				
LEP Site	The individual areas proposed for rezoning within the study area				
LGA	Local Government Area				
NPWS	National Parks and Wildlife Services				
NSW	New South Wales				
OEH	Office of Environment and Heritage				
study area	Cumulatively all components disturbance areas affected by the proposal				



1 Introduction

1.1 Background

AREA Environmental Consultants & Communication (AREA) was commissioned by Murrumbidgee Council to review their Draft Land Use Plan (the proposal) in the context of Aboriginal cultural heritage. The proposal includes the rezoning of areas covering the towns of Coleambally, Jerilderie and Darlington Point in the Murrumbidgee Local Government Area (LGA; Figure 1-1). This review aims to provide a general assessment of likely heritage constraints and recommendations within each zone.

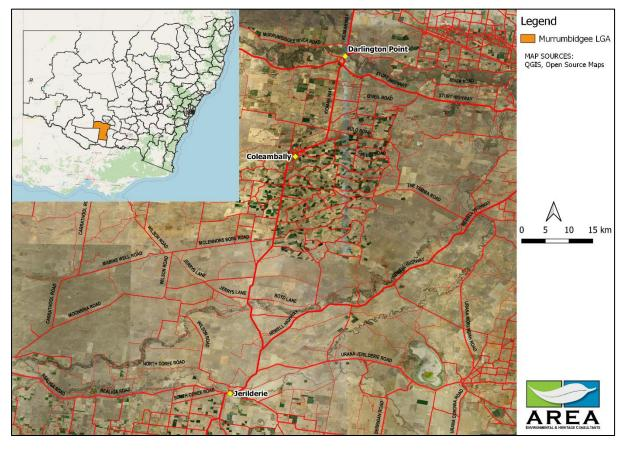


Figure 1-1: Location of the Townships Subject to the Proposal



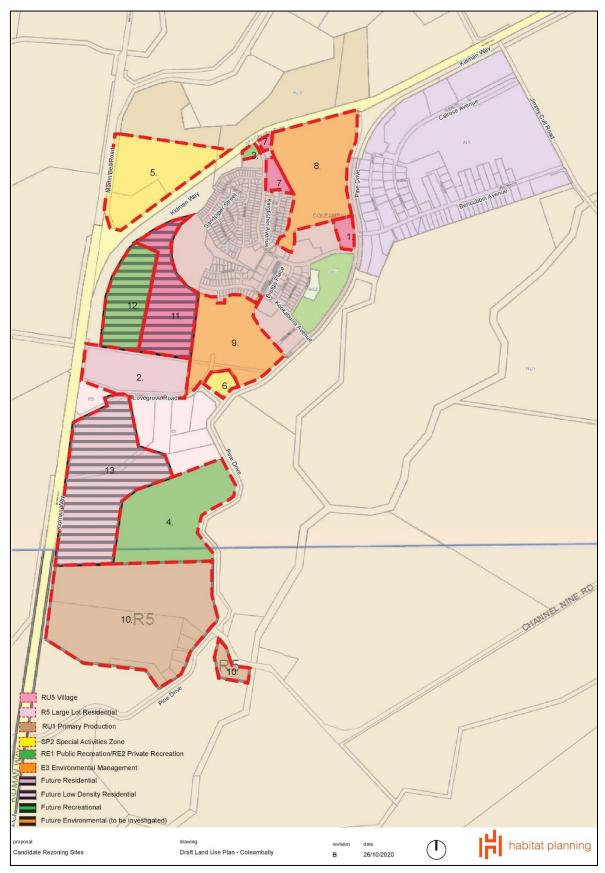


Figure 1-2: Draft Land Use Plan for Coleambally (Source: Habitat Planning)

Murrumbidgee Land Use Plan Aboriginal Cultural Heritage Review





Figure 1-3: Draft Land Use Plan for Jerilderie (Source: Habitat Planning)



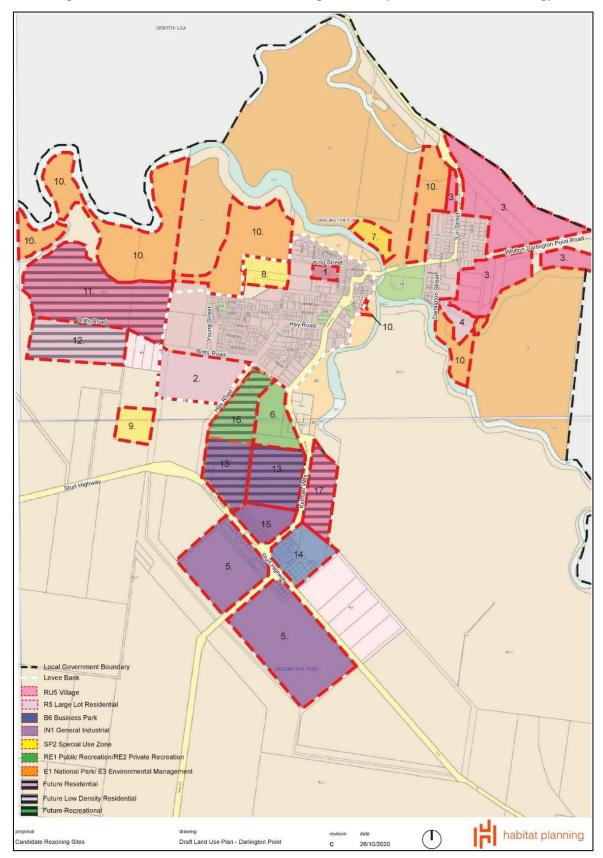


Figure 1-4: Draft Land Use Plan for Darlington Point (Source: Habitat Planning)

1.2 Proposal Description

All land within the proposal is the 'study area' for the purposes of this assessment. There are multiple zones within the study area (LEP Sites). The proposal defines zones of current and future land use activities. Some of the proposed zones align with current zoning and land uses while others have changed in type. Figures Figure 1-2 to Figure 1-4. The following list describes the types of zones that will be applied:

- Village
- Large Lot Residential
- Future Residential
- Future Low Density Residential
- Primary Production
- Public and Private Recreation
- Future Recreational

- Environmental Management
- Future Environmental
- General Industrial
- Future Industrial
- Business Park
- Special Activities

1.3 Review Structure

This review aims to broadly describe the Aboriginal heritage potential for each of the land use zones that form the proposal and provide a general indication of the constraints that the proposed land uses would face from a heritage perspective.

The heritage potential for the study area is assessed at the desktop level only. The following methods have been used to gauge heritage potential:

- Databases have been searched for known recordings of Aboriginal heritage within the vicinity of the study area.
- A selection of previous archaeological work and literary sources have been reviewed to provide further context.
- Landscape factors have been taken into consideration to assess archaeological sensitivity and existing disturbances.

These methods have been used to formulate a predictive model for Aboriginal cultural heritage within the study area. A general assessment of heritage potential has been provided for each zone. Heritage potential has been taken into account to determine broad heritage recommendations for the proposed land use activities in each zone.

1.4 Project personnel

This assessment was carried out by appropriately experienced or qualified staff (Table 1-1). Nick Harrop of AREA undertook the review. Anna Darby edited the report.



Name	Position	CV Details	Suitability for the task				
Nick Harrop	Heritage Manager; author	 Bachelor of Arts (Hons) in Prehistoric and Historic Archaeology. University of Sydney Master of Teaching. University of New England WHS White Card Cert 4 in 4WD training (Nationally recognised training) 	 Nick has worked in Australian archaeology since 2002. He has been involved in all levels of assessment in historical and Aboriginal archaeology. Nick has worked in a senior consultant position since 2011. 				
Anna Darby	Archaeolog ist. Reviewed the report	 Bachelor of Arts and Bachelor of Science (Archaeology, Paleoanthropology and Forensic Science). University of New England Bachelor of Science (Honours). University of New England 	• Anna has worked in Australian archaeology since 2015. She has been involved in all levels of assessment in Aboriginal archaeology, including survey and excavation. She has also worked to varying degrees in historical archaeology.				

Table 1-1: Summary the project team's qualifications



2 Legislative Context

2.1 Relevant Legislation

2.1.1 The Burra Charter (Australia ICOMOS 2013)

Australia ICOMOS (International Council on Monuments and Sites) has developed a set of principles and practices for the management of cultural heritage in Australia. Local government authorities including the NSW DPIE have used the Burra Charter to guide their own heritage management documents. The charter promotes the conservation of places of cultural significance (Australia ICOMOS, 2013: 3). It placed an emphasis on understanding significance as the basis for managing the heritage values for a place, as well as the importance of consulting with community groups to achieve this understanding (Australia ICOMOS, 2013: 4, 8).

2.1.2 Environment Protection and Biodiversity Conservation Act 1999 (EPBC Act)

The EPBC Act is the primary framework of legislation for the protection of nationally significant ecological communities and heritage places. The act also has jurisdiction over environmental impacts other than those of national significance where they occur on commonwealth-owned land. The EPBC Act becomes the primary piece of legislation for the approval of a project when a proposal may significantly impact a matter of national environmental significance. In this case, the assessment is referred to the Department of Agriculture, Water and Environment.

2.1.3 Environmental Planning and Assessment Act 1979 (EP&A Act)

The EP&A Act is the key piece of legislation in NSW for development approvals. Parts 4 (Development assessment & consent) and 5 (Infrastructure and environmental impact assessment) of the Act provide the framework for assessment and approval for most developments. Parts 4.1 and 5.1 refer to the State significant developments and State significant infrastructure and have more flexible approval pathways.

2.1.4 National Parks and Wildlife Act 1974 (NPW Act)

Under the NPW Act, the Director-General of the NPW is responsible for the care and protection of Aboriginal objects and places in NSW. An *Aboriginal object* means any deposit, object or material evidence (not being a handicraft made for sale) relating to the Aboriginal habitation of the area that comprises New South Wales, being habitation before or concurrent with (or both) the occupation of that area by persons of non-Aboriginal extraction, and includes Aboriginal remains. An *Aboriginal place* means any place of special significance with respect to Aboriginal culture as declared by the Minister.

Under Section 86 of the Act, a person must not harm an Aboriginal object or place. However, the Chief Executive may issue an Aboriginal Heritage Impact Permit (AHIP) subject to conditions. Penalties are in place for anyone who breaches these conditions or knowingly defaces or destroys and Aboriginal object or place without a permit.

2.1.5 The Murrumbidgee LEP 2013 and Jerilderie LEP 2012

The Murrumbidgee Local Environment Plan (LEP 2013) provides statutory protection for certain places listed as being of heritage significance, both Aboriginal and non-Aboriginal. It ensures that essential best practice components of the heritage decision making process are followed.

Murrumbidgee Land Use Plan Aboriginal Cultural Heritage Review



2.1.6 Code of Practice for Archaeological Investigation of Aboriginal Objects in NSW

This Code of Practice establishes the requirements for undertaking test excavation as part of archaeological investigation without an Aboriginal Heritage Impact Permit (AHIP) and the requirements when carrying out archaeological investigation in NSW where an application for an AHIP is likely to be made.

2.1.7 Guide to Investigating, Assessing and Reporting on Aboriginal Cultural Heritage in NSW

This guidance document provides direction regarding the process for investigating and assessing Aboriginal cultural heritage in NSW and presents the NSW government's requirements for an Aboriginal cultural heritage assessment report. Under this document, and the NPW Act, value (social, historical, scientific, and aesthetic) is assessed, type and extent of harm is determined, avoidance and minimisation and management principles are applied. Consultation with Aboriginal people is an integral part of the process of investigating and assessing Aboriginal cultural heritage.



3 Landscape features

3.1 Overview

A review of the landscape of the Development Site and surrounds allows for comparison with other areas archaeologically investigated. It also assists in assessing existing and previous disturbances which may have affected the integrity of archaeological remains. Environmental features such as landforms, topography, water sources, geology, soils, and vegetation are also relevant for an archaeological assessment.

The proposal is in the Riverina Bioregion - Murrumbidgee subregion.

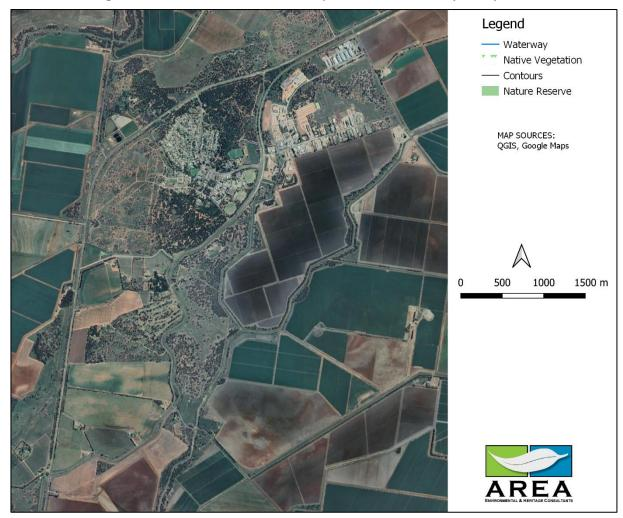


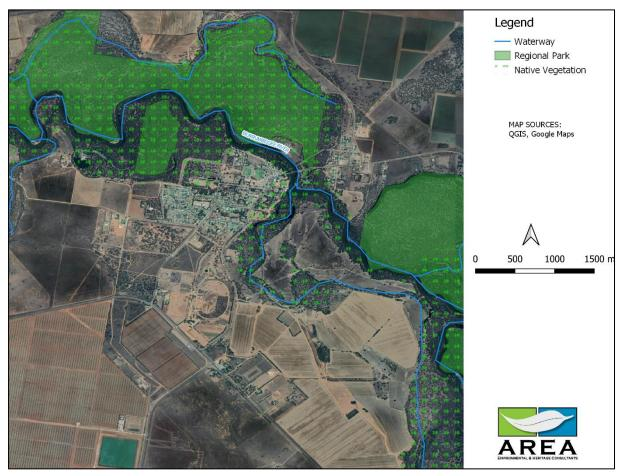
Figure 3-1: Overview of the Landscape of the Coleambally Study Area





Figure 3-2: Overview of the Landscape of the Jerilderie Study Area

Figure 3-3: Overview of the Landscape of the Darlington Point Study Area





3.2 Current Disturbance

The study area for the proposal overlaps with townships and their immediate surrounds. Typically, these areas have high levels of existing disturbances. The townships include obvious disturbance from building construction. The surrounds of the townships have been subject to varying levels of tree clearance, although remnant canopy-level vegetation is typically higher nearby to the towns than throughout the broader landscape. Infrastructure features such as roads is also a notable form of existing disturbance.

3.3 Landforms and Topography

The Murrumbidgee subregion consists of alluvial fans with distributary channels, floodplains, and undulating plains with depressions (OEH, 2013). Elevation varies very little in all three study areas.

3.4 Waterways

The Darlington Point study area is adjacent to the Murrumbidgee River, a Strahler 4th-order stream and reliable water source (Figure 3-3). Jerilderie lies in between Algudgerie Creek and Billabong Creek providing partly perennial water to the town (Figure 3-2). In contrast, Coleambally has no named water courses and the area is reliant on irrigation (Figure 3-1).

3.5 Geology and Soils

The Murrumbidgee subregion contains quaternary alluvial sediments (OEH, 2013). Red brown earths, grey and brown clays and deep siliceous sands on dunes are common soil types. Clay and sand with source bordering dunes and lakes are also present.

3.6 Vegetation

The following vegetation is typical of the Murrumbidgee subregion (OEH, 2013):

- River red gum and river cooba on channels
- Black box, lignum and old man saltbush on floodplains
- Myall and old man saltbush with other saltbush and grasses formerly widespread on backplains
- White cypress pine on dunes

The NSW DPIE vegetation map for the Riverina bioregion provides broad vegetation types. All three study areas contain large areas of 'cleared or cropped' vegetation types. The remnant native vegetation types give us an indication of what likely would have been typical prior to the settlement of the area by non-Aboriginal people.

Coleambally contains remnant callitris woodland on prior streams. Riverine woodland and grassland are present in Jerilderie's surrounds. The surrounds of Darlington Point also includes riverine woodland.



3.7 Climate

The nearest complete and current climate statistics are available from the Yanco agricultural institute (BOM, 2021;Table 3-1). The region experiences hot summers and warm daytime temperatures throughout the year. Overnight temperatures are cold from May to September. Rainfall is relatively low but consistent throughout the year.

Statistics	Jan	Feb	Mar	Apr	Мау	Jun	Jul	Aug	Sep	Oct	Nov	Dec	Annual	Y	'ears
							T	empe	rature	Э					
Mean maximum temperature (°C)	34.3	32.5	29.0	24.4	19.0	15.2	14.5	16.3	20.6	25.0	28.9	30.8	24.2	21	1999 2020
Mean minimum temperature (°C)	19.1	18.4	15.5	11.8	7.7	5.6	4.9	5.2	7.7	10.7	14.3	16.2	11.4	21	1999 2020
Mean rainfall (mm)	29.2	30.8	33.2	30.4	35.6	34.6	33.3	35.3	34.8	36.8	29.6	30.4	394.0	64	1957 2020



4 Archaeological Context

4.1 Aboriginal Cultural Heritage

The study area is within the south-western portion of Wiradjuri lands (AIATSIS, 2021). The Wiradjuri cover a very large area and there is significant variation in their cultural practices within their lands according to cultural sub-groups. In 1904, the anthropologist Alfred Howitt described the Wiradjuri around Narrandera as the 'prickly lizard' group (as cited in Martin & Pardoe, 2001, p.22).

Robert Matthews described the initiation ceremonies of the Murrumbidgee Wiradjuri as being different from their northern counterparts (1897 as cited in Martin & Pardoe, 2001, p.22). Another point of difference is that burials in the Murrumbidgee area not only took place nearby to water but also away from water on the plains (Martin & Pardoe, 2001, p.37)

The Wiradjuri of the eastern Murrumbidgee basin used their lands in a variety of ways to secure reliable resources. The region can be broadly split into four main landscape types: major streams, lakes, swamps/reed beds and plains. The study area generally overlaps with two of these types, major streams (in the case of Jerilderie and Darlington Point) and plains. The plains were most likely exploited in the aftermath of heavy inundation. The local population likely retreated to the main waterway corridors once floodwaters had dried up.

Resources available in the riverine areas included typical game such as kangaroo, emu, possum and fish. In addition daisy yams, the tubers of lilies and orchids, stands of bracken fern, and Kurrajong roots were also exploited (Kabaila, 1998: 12 as cited in OzArk 2013). Freshwater mussels were also commonly eaten as evidenced by shell midden mounds along the Murrumbidgee (Martin & Pardoe, 2001, p.36). Bark from trees near the rivers was extracted for canoes, shelter and other implements (Martin & Pardoe, 2001, p.35).

4.1.1 Regional Archaeological Context

There is a growing body of archaeological investigations in the eastern Murrumbidgee subregion. There have been numerous compliance-based heritage assessments that have added to the archaeological record. However, this information is somewhat piece-meal and only a selection is presented in the summary below.

A 2001 study by Sarah Martin and Colin Pardoe is the most holistic attempt at an archaeological insight into the region. Martin and Pardoe conducted an Aboriginal cultural heritage study of the 'Murrumbidgee Province', a similar area to the IBRA Murrumbidgee subregion. They produced a synthesis of Aboriginal cultural heritage of the region using available archaeological studies, historical accounts, consultation with Aboriginal groups in the region and new fieldwork data.

The study produced an in-depth analysis of site distribution with the conclusion that sites are clearly concentrated at waterways, particularly at junctions with prior streams. 'Mounds', often including burials, were also a common feature that stood out in relief against the Riverina plains.

OzArk EHM have conducted several compliance-based archaeological investigations in the region. Three of these are considered here:

• In 2013 OzArk undertook a heritage assessment for the upgrade of the Darlington Point levee. Three culturally-modified trees were recorded during the assessment.

Murrumbidgee Land Use Plan Aboriginal Cultural Heritage Review



- OzArk (2013) assessed an electricity transmission line corridor between Yanco and Uranquinty for a proposed upgrade. No sites of Aboriginal cultural heritage were recorded but ground surface visibility was low. Six sites were recorded on the AHIMS database within one kilometre of the transmission line at the time of the assessment, with culturally-modified (scarred) trees the dominant site type.
- In 2014 OzArk assessed 1160ha at Euroley for a proposed poultry farm. Two culturally-modified trees and a hearth (fireplace) were recorded during the survey. The study area was nine kilometres from the nearest names waterway and there were only ephemeral waterways nearby.

NGH Environmental conducted two assessments for solar farms in the region:

- NGH (2017) assessed the area for Avonlie Solar farm near Narrandera, approximately 70km to the east of the study area. They recorded four artefact scatters, a scarred tree and 64 isolated stone artefacts. NGH noted that culturally-modified trees and hearths would have likely been present if not for agricultural disturbances. There were no named water courses within the assessed area but Sandy Creek was 1.2km away.
- NGH (2017) assessed 555ha for the Coleambally solar farm. No Aboriginal sites were recorded but it was noted that there was significant pre-existing disturbances.

The regional archaeological context indicates a strong association between evidence of Aboriginal occupation and reliable water sources. This is typical of the archaeological record broadly, but there are some nuances in the Murrumbidgee region. Recorded sites are more likely near the junctions of major waterways with other waterways. They are also likely near ephemeral water courses, including relict water courses, drainage lines and depressions in the landscape.

4.1.2 Local Archaeological Context

Databases were searched to locate previous archaeological studies and Aboriginal sites in the Development Site. The results of these searches are summarised in Tables 4-1 to 4-3 and presented in Appendix A. The proximity of nearby previously-recorded sites to the three study areas is presented in Figures 5-1 to 5-3. The location of Aboriginal sites is considered culturally sensitive information. It is advised that this information, including the Aboriginal Heritage Information Management System (AHIMS) data appearing on the heritage map for the proposal be removed from this report if it is to enter the public domain.

Database	Date of Search	Parameters	Results		
Aboriginal Heritage Information Management System (AHIMS)	25/02/21	GDA Zone 55 Eastings 392500 – 402500 Northings 6043100 - 6053100	Seven sites were recorded within the search area.		
Murrumbidgee LEP 2013	25/02/21	Coleambally	There were no results in the search area relating to Aboriginal heritage.		
Native Title Vision https://nntt.maps.arcgis.c om/	25/02/21	NSW	No active or determined Native Title claims were in place in the study area.		
State Heritage Register http://www.environment.n sw.gov.au/heritageapp/he ritagesearch.aspx	25/02/21	Murrumbidgee LGA	There were no results in the search area relating to Aboriginal heritage.		

Table 4 1, Summar	v of database searches	for Aboriginal Har	ritaga in the Calcombal	ly area
Table 4-1. Sullillar	y ui ualavase sealches	IUI ADUIIGIIIAI HEI	ritage in the Coleambal	iy alea



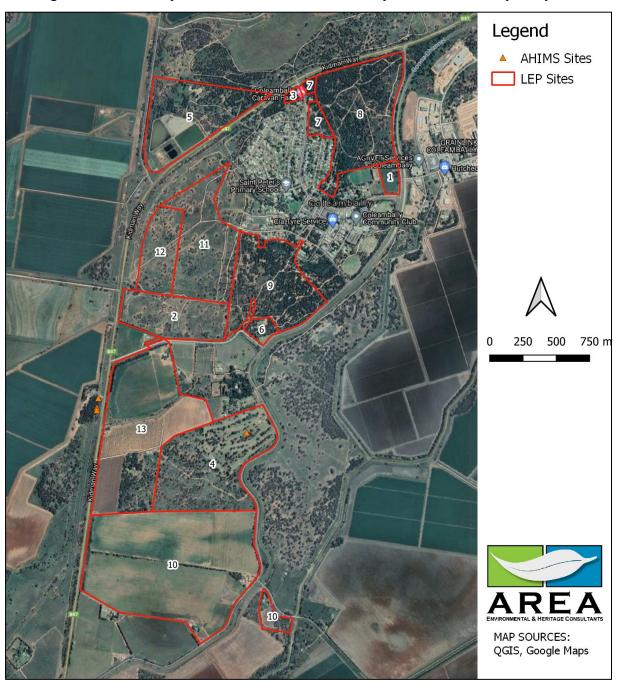


Figure 4-1: Previously-recorded sites within and nearby to the Coleambally study area



Table 4-2: Summary of database searches for Aboriginal Heritage in the Jerilderie area

Database	Date of Search	Parameters	Results		
Aboriginal Heritage Information Management System (AHIMS)	25/02/21	GDA Zone 55 Eastings 379600 - 389600 Northings 6081600 - 6091600	Four sites were recorded in the search area.		
Jerilderie LEP 2012	25/02/21	Jerilderie	There were no results in the search area relating to Aboriginal heritage.		
Native Title Vision https://nntt.maps.arcgis.c om/	25/02/21	NSW	No active or determined Native Title claims were in place in the study area.		
State Heritage Register http://www.environment.n sw.gov.au/heritageapp/he ritagesearch.aspx	25/02/21	Murrumbidgee LGA	There were no results in the search area relating to Aboriginal heritage.		

Figure 4-2: Previously-recorded sites within and nearby to the Jerilderie study area

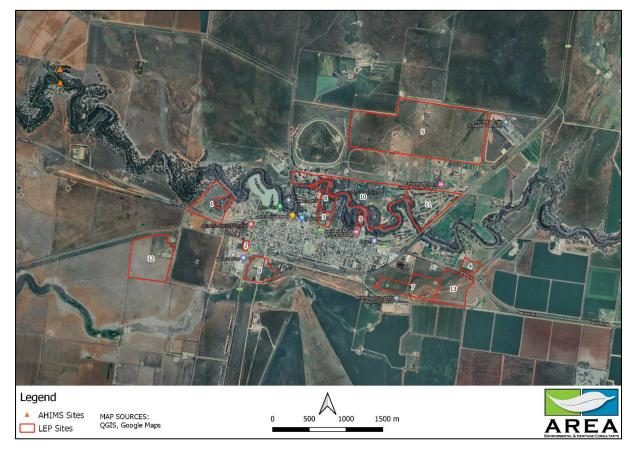
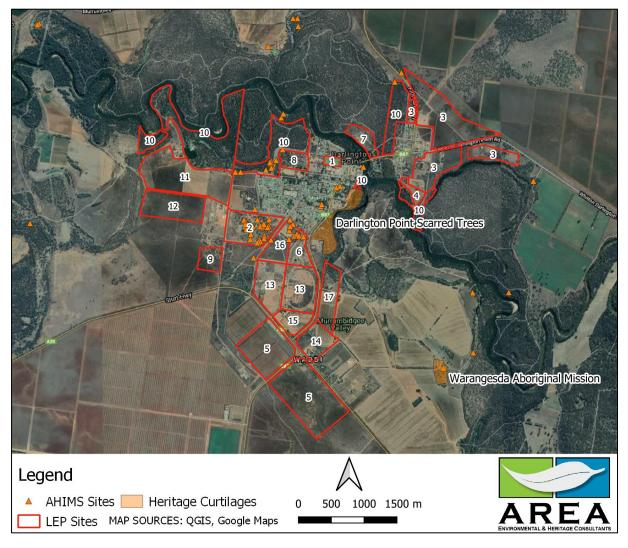




Table 4-3: Summary of database searches for Aboriginal Heritage in the Darlington Point area

Database	Date of Search	Parameters	Results
Aboriginal Heritage Information Management System (AHIMS)	25/02/21	GDA Zone 55 Eastings 403000 - 413000 Northings 6043100 - 6053100	77 sites were recorded in the search area.
Murrumbidgee LEP 2013	25/02/21	Darlington Point	Two sites were recorded within the search area relating to Aboriginal heritage (Waddie Creek scarred trees and Warangesda Aboriginal Mission and Station).
Native Title Vision https://nntt.maps.arcgis.c om/	25/02/21	NSW	No active or determined Native Title claims were in place in the study area.
State Heritage Register http://www.environment.n sw.gov.au/heritageapp/he ritagesearch.aspx	25/02/21	Murrumbidgee LGA	Two sites were recorded within the search area relating to Aboriginal heritage (Waddie Creek scarred trees and Warangesda Aboriginal Mission and Station). Warangesda Aboriginal Mission and Station is listed as having State significance.

Figure 4-3: Previously-recorded sites within and nearby to the Darlington Point study area



Murrumbidgee Land Use Plan Aboriginal Cultural Heritage Review



All previously-recorded sites within five kilometres of Coleambally were culturally-modified trees registered on the AHIMS database. One site is within the study area and three are within 100m. No other Aboriginal heritage sites were recorded on a searched database.

Four sites have been recorded within five kilometres of Jerilderie, all on the AHIMS database. Three are culturally-modified trees and a stone artefact site comprise the previously-recorded sites. The nearest of these is approximately 2.5km from the study area. No other Aboriginal heritage sites were recorded on a searched database.

The database results were more numerous for Darlington point. There were 77 Aboriginal sites on the AHIMS database within five kilometres of Darlington Point. Culturally modified trees were the most dominant site type, appearing at 70 sites. Other site types present included a small number of artefact scatters, two ceremonial sites, a burial, a hearth, a shell (midden) site and a restricted site.

Two sites were recorded on the Murrumbidgee LEP and the State Heritage Inventory. The Warangesda Aboriginal Mission and Station (SHI database #5055095; Murrumbidgee LEP Item A4) is a State heritage listed item is a significant Aboriginal and historic site. It is approximately 1.5km south east of the study area. The Waddie Creek Scarred Trees (SHI database #2100005; Murrumbidgee LEP Item A5) is an area adjacent to the study area that presumably contains culturally-modified trees. These trees are not registered on the AHIMS database.



5 Aboriginal Heritage Potential

5.1 Overview

This section seeks to synthesis the archaeological context presented in Section 4 and provide a summary of archaeological potential for each of the three study areas. The broad patterns ascertained from the regional archaeological context are combined with local recorded archaeological sites and landscape factors to assess the likelihood of Aboriginal heritage in each of the LEP sites at a desktop level. It is important to note that this does not replace development-specific assessment and that a physical inspection is generally recommended for individual impacts.

5.2 Regional Predictive Model

A predictive archaeological model draws general conclusions about the likelihood of cultural heritage remains in an area based on the archaeological and landscape contexts.

The archaeological context indicates a strong association between evidence of Aboriginal occupation and reliable water sources. More specifically, sites are more likely near the junctions of major waterways with other waterways. There is also an increased likelihood of sites near ephemeral water courses. The main water courses relevant to the study area are the Murrumbidgee River, which is adjacent to the Darlington Point study area, and Billabong and Algudgerie creeks adjacent to the Jerilderie study area.

Previous archaeological studies have identified culturally-modified trees as a very common site type. Stone artefact sites are common in the broader region but are in low numbers nearby to the study area. Burial mounds, hearths and ceremonial sites also appear in the archaeological record of the Murrumbidgee region.

5.3 Site-Specific Archaeological Potential

The archaeological potential for each LEP site within the three study areas is presented below.

5.3.1 Coleambally

Generally, the Coleambally study area has low archaeological potential due to its distance from reliable water. It is important to note that prior streams may be present within or nearby to the study area. One previously-recorded Aboriginal site is within the study area and three others are within 100m. All previously-recorded Aboriginal sites are culturally-modified trees. This site type is possible within the study area wherever there are remnant mature native trees. There are low levels of existing disturbances in many of the LEP sites which increases the likelihood of remnant heritage. The heritage potential of the Coleambally is summarised in Table 5-1.



LEP Site	Previously- recorded Heritage	Existing Disturbances	Heritage Potential
1	Nil	Moderate : historical land clearing, possible grazing/plough agriculture, informal vehicle tracks	Culturally-modified trees are possible but unlikely where mature trees are remnant. Other site types have a low likelihood and if present would probably be disturbed to some extent.
2	Nil	Moderate: historical land clearing with regrowth, possible grazing agriculture, informal vehicle tracks	Culturally-modified trees are possible but unlikely where mature trees are remnant. Other site types have a low likelihood and if present would probably be disturbed to some extent.
3	Nil	Low-Moderate: Currently a public recreation area with remnant mature vegetation, some facilities	Culturally-modified trees are possible but where mature trees of suitable type are remnant. Other site types have a low likelihood to be present.
4	1 site	Moderate : Approximately half the area is currently a golf course which includes significant landscape modification. Mature vegetation is remnant in sections of the golf course and elsewhere. Light vehicle tracks and possible historical agricultural activity is present.	There is a very low likelihood of intact heritage sites in the landscaped portions of the study area (i.e. fairways, greens, bunkers etc). Culturally-modified trees are possible within areas of remnant mature trees and one recorded site is present. Other site types are unlikely but may be present.
5	Nil	Variable-High: A significant portion of this LEP site appears to be a water treatment area which is highly modified. There are various tracks and other disturbances in the site. Some areas have low-moderate impacts.	There is a very low likelihood of heritage sites or places within much of this LEP site. Heritage sites are possible where impacts are lower.
6	Nil	Moderate : Currently a special activities area with some remnant mature vegetation, areas of significant ground surface disturbance.	Culturally-modified trees are possible but unlikely where mature trees are remnant. Other site types have a low likelihood and if present would probably be disturbed to some extent.
7	Nil	Low-Moderate : Appears to be currently relatively undisturbed, there is remnant mature vegetation but possible historical clearance, light vehicle tracks.	Heritage sites are generally unlikely in the Coleambally study area but, if present, would likely be undisturbed in this LEP site. Culturally- modified trees are the most likely site type.
8	Nil	Low-Moderate : Appears to be currently relatively undisturbed, there is remnant mature vegetation but possible historical clearance, light vehicle tracks.	Heritage sites are generally unlikely in the Coleambally study area but, if present, would likely be undisturbed in this LEP site. Culturally- modified trees are the most likely site type.
9	Nil	Low-Moderate : Appears to be currently relatively undisturbed, there is remnant mature vegetation but possible historical clearance, light vehicle tracks.	Heritage sites are generally unlikely in the Coleambally study area but, if present, would likely be undisturbed in this LEP site. Culturally- modified trees are the most likely site type.
10	Nil	Moderate-High : Currently zoned as primary production, mostly cropped agriculture, house and yard, largely cleared, small remnant stand of trees.	There is a very low likelihood of heritage sites or places within much of this LEP site. Heritage sites are possible where impacts are lower.
11	Nil	Moderate : historical land clearing and agriculture (grazing?) with some remnant mature trees, informal vehicle tracks	There is generally a low likelihood of Aboriginal heritage in this LEP site due to the regional archaeological context and land clearing. Culturally-modified trees are possible.
12	Nil	Moderate : historical land clearing and agriculture (grazing?) with some remnant mature trees, informal vehicle tracks	There is generally a low likelihood of Aboriginal heritage in this LEP site due to the regional archaeological context and land clearing. Culturally-modified trees are possible.
13	Nil	Moderate-High : Currently zoned as primary production, mostly cropped agriculture, house and yard, largely cleared, small remnant stand of trees	There is a very low likelihood of heritage sites or places within much of this LEP site. Heritage sites are possible where impacts are lower.



5.3.2 Jerilderie

Very few sites of Aboriginal heritage were recorded nearby to Jerilderie on the databases searched and there were none within two kilometres of the town. This may be a function of the low numbers and scale of existing heritage assessments. The proximity of the town to reliable water indicates that unrecorded heritage sites are very likely where historical disturbances are low. Many of the LEP sites have moderate to high levels of existing disturbances which reduces heritage potential. However, there are pockets of relatively undisturbed land in the study area that have high archaeological potential. The heritage potential of the Jerilderie is summarised in Table 5-2.

LEP Site	Previously- recorded Heritage	Existing Disturbances	Heritage Potential
1	Nil	Moderate : historical land clearing, grazing agriculture, informal vehicle tracks	There is moderate archaeological potential within this LEP site, particularly in the less disturbed areas closer to Billabong Creek. There is some potential for culturally- modified trees where mature trees are remnant. Other site types would likely have some surface disturbance but would likely be relatively intact if present in the subsurface.
2	Nil	High : Significantly developed, land clearance and landscape modification.	This LEP site has low heritage potential. Subsurface archaeological remains are possible as the site is only 500m from reliable water, but it is unlikely that this is the case.
3	Nil	Moderate: Largely cleared of mature vegetation, residential development causing high impact in some areas, possible agricultural land use in other areas	Overall low-moderate heritage potential. The proximity of the LEP site to reliable water indicate it would have had high archaeological potential prior to development. The historical levels of disturbance in this LEP site indicate limit heritage potential to possible sub-surface remains with surface impacts.
4	Nil	Moderate : Cleared of mature vegetation, agricultural land use (grazing?)	Overall low-moderate heritage potential. The proximity of the LEP site to reliable water indicate it would have had high archaeological potential prior to development. The historical levels of disturbance in this LEP site indicate limit heritage potential to possible sub-surface remains with surface impacts.
5	Nil	Moderate-High: Significant agricultural disturbances throughout (cropping), some residential buildings, small area of less intensive agriculture (grazing)	There is low heritage potential overall due to significant agricultural impacts. Cultural modification is possible on the scattered remnant trees. The LEP site is over 500m from reliable water.
6	Nil	High : Buildings, land clearance, agriculture, landscape modification, rail line	Low heritage potential due to high levels of existing disturbance and the LEP site being over 500m from reliable water.
7	Nil	Moderate-High : Significant agricultural disturbances throughout (cropping), land clearance throughout, informal dirt tracks	There is low heritage potential overall due to significant agricultural impacts. The LEP site is over 500m from reliable water.
8	Nil	Low-Moderate : some land clearance and surface disturbance in one section	This LEP site has high heritage potential. There are sections where land clearance has not occurred and surface disturbance is nil to low. The site has direct access to reliable water. Culturally-modified trees are possible as well as other site types.
9	Nil	Low-Moderate: some land clearance and surface disturbance in one section	This LEP site has high heritage potential. There are sections where land clearance has not occurred and surface disturbance is nil to low. The site has direct access to reliable water. Culturally-modified trees are possible as well as other Aboriginal site types.

Table 5-2: Heritage	notential in the	Jerilderie	study area
I able J-Z. Heillaye	potential in the	Jeinneine	Sluuy alea



LEP Site	Previously- recorded Heritage	Existing Disturbances	Heritage Potential
10	Nil	Variable : large sections of cleared land for agricultural purposes (cropping), buildings, dirt tracks	Heritage potential is highly variable in this LEP site. Where land clearance has taken place, potential is low as this form of disturbance is coupled with impacts from ploughing, buildings and vehicle track construction. Areas of low disturbance have high heritage potential.
11	Nil	Moderate-High: Currently a golf course which includes significant landscape modification, mature vegetation is remnant in sections	Overall there is a moderate heritage potential. There are numerous remnant mature trees which may be culturally- modified. If present, other site types would likely have been impacted by landscaping but sub-surface remains are possible.
12	Nil	Moderate-High: Significant agricultural disturbances throughout (cropping?), some buildings and hard stand areas, dirt tracks	There is low heritage potential overall due to significant agricultural impacts and other development. Cultural modification is possible on the scattered remnant trees. The LEP site is over 500m from reliable water.
13	Nil	Moderate-High: Significant agricultural disturbances throughout (cropping), land clearance throughout, informal dirt tracks	There is low heritage potential overall due to significant agricultural impacts. The LEP site is over 500m from reliable water.

5.3.3 Darlington Point

The Darlington Point study area includes 45 previously-recorded Aboriginal sites, 42 of which are culturally-modified trees. Much of the study area is adjacent or nearby to the Murrumbidgee River. On these bases alone, the study area generally has high Aboriginal heritage potential. However, there are portions of the study area that have high levels of disturbance and are distant from the Murrumbidgee River and other water sources. The heritage potential of the Jerilderie is summarised in Table 5-3.

LEP Site	Previously- recorded Heritage	Existing Disturbances	Heritage Potential
1	Nil	Moderate-High : sporting field, near total tree clearance	Overall, there is a low-moderate heritage potential. The LEP site is nearby to the Murrumbidgee River which increases heritage potential. However, there has been substantial disturbance and removal of mature trees which are the basis for the most common site type. If present, sites would likely have been impacted by landscaping but sub-surface remains are possible.
2	25 Sites	Moderate : Historical tree clearance and various surface disturbances in those cleared areas, low disturbance where mature trees are remnant	This LEP site has moderate-high heritage potential on the basis of the large number of previously recorded sites present. The area has been archaeologically surveyed so additional sites with surface manifestations are unlikely. The significant distance of the LEP site from the Murrumbidgee River decreases the likelihood of subsurface site types.
3	Nil	Moderate-High: Significant agricultural disturbances throughout (cropping), some residential buildings, small area of less intensive agriculture (grazing)	There is low-moderate heritage potential overall due to significant agricultural impacts. Cultural modification is possible on the scattered remnant trees. Heritage potential is highest in the stand of remnant mature trees nearest to the Murrumbidgee River. Much of the LEP site is several hundred metres from reliable water.
4	Nil	Moderate : Cleared of mature vegetation, agricultural land use (grazing?)	Overall low-moderate heritage potential. The proximity of the LEP site to reliable water indicate it would have had high archaeological potential prior to development. The historical levels of disturbance in this LEP site indicate limit heritage potential to possible sub-surface remains with surface impacts.

Table 5-3: Heritage potential in the Darlington Point study area

Murrumbidgee Land Use Plan Aboriginal Cultural Heritage Review



LEP Site	Previously- recorded	Existing Disturbances	Heritage Potential
5	Heritage Nil	Moderate-High: Significant agricultural disturbances throughout (cropping), residential buildings, small area of less intensive agriculture (grazing)	There is low heritage potential overall due to significant agricultural impacts. Cultural modification is possible on the scattered remnant trees. The LEP site is over 500m from reliable water.
6	3 Sites	Moderate-High : Currently a golf course which includes significant landscape modification, mature vegetation is remnant in sections.	Overall, there is a moderate heritage potential. There are 3 previously-recorded sites present and a tributary to the Murrumbidgee River is as near as 300m from the LEP site. There are numerous remnant mature trees which may be culturally-modified. The three previously-recorded sites are all culturally-modified tree. If present, other site types would likely have been impacted by landscaping but sub-surface remains are possible.
7	Nil	Moderate-High: Significant disturbances of uncertain type, land clearance up to banks of river	Overall, there is a low-moderate heritage potential. Heritage potential would be higher based on proximity to the river but the heavy disturbance limits potential to possible subsurface remains with surface impacts.
8	Nil	Variable: Disturbance is very high in the southern half due to heavy landscape modification. Disturbance is relatively low to the north	Heritage potential is moderate-high in the northern half of this LEP site where disturbances are low. Previously-recorded sites are nearby and the Murrumbidgee River is reasonably nearby. Potential is low-moderate elsewhere .
9	Nil	Low-Moderate: Largely cleared of mature vegetation, agricultural impacts	This LEP site has low-moderate heritage potential. There is no nearby reliable water and most of the area has been cleared. There is some potential for culturally-modified trees based on the remnant mature trees and the nearby previously- recorded sites of that type.
10	12 Sites	Low: Some small areas of land clearance and miscellaneous impacts, otherwise undisturbed	There is high heritage potential in this LEP site. The site is largely undisturbed, nearby to reliable water and contains previously recorded heritage sites of various types. Part of the LEP site is adjacent to the confluence of the Murrumbidgee River and Uri Creek, a prime landscape condition in terms of archaeological potential in the region.
11	Nil	Moderate : historical land clearing, grazing and cropping agriculture, informal vehicle tracks	There is low-moderate archaeological potential within this LEP site due to the nearby creek. There is some potential for culturally-modified trees where mature trees are remnant. Other site types would likely have some surface disturbance but would likely be relatively intact if present in the subsurface.
12	Nil	Moderate : historical land clearing, grazing and cropping agriculture, informal vehicle tracks	There is low-moderate archaeological potential within this LEP site due to the nearby creek. There is some potential for culturally-modified trees where mature trees are remnant. Other site types would likely have some surface disturbance but would likely be relatively intact if present in the subsurface.
13	Nil	Moderate-High: Significant agricultural disturbances throughout (cropping), some residential buildings, small area of less intensive agriculture (grazing)	There is low heritage potential overall due to significant agricultural impacts and distance from water. Cultural modification is possible on the scattered remnant trees.



LEP Site	Previously- recorded Heritage	Existing Disturbances	Heritage Potential
14	Nil	Moderate-High: Significant agricultural disturbances throughout (cropping), some residential buildings, small area of less intensive agriculture (grazing)	There is low heritage potential overall due to significant agricultural impacts and distance from water. Cultural modification is possible on the scattered remnant trees.
15	Nil	Moderate-High: Significant agricultural disturbances throughout (cropping), some residential buildings, small area of less intensive agriculture (grazing)	There is low heritage potential overall due to significant agricultural impacts and distance from water. Cultural modification is possible on the scattered remnant trees.
16	5 Sites	Moderate : Historical tree clearance and various surface disturbances in those cleared areas, low disturbance where mature trees are remnant	This LEP site has moderate-high heritage potential based on the presence of previously recorded sites present. The area has been archaeologically surveyed so additional sites with surface manifestations are unlikely. The significant distance of the LEP site from the Murrumbidgee River decreases the likelihood of subsurface site types.
17	Nil	Moderate-High: Significant agricultural disturbances throughout (cropping), residential building, small area of less intensive agriculture (grazing)	There is low-moderate heritage potential overall due to significant agricultural impacts. Cultural modification is possible on the scattered remnant trees. Heritage potential is highest in the stand of remnant mature trees nearest to the creek line in the north.



6 Management Recommendations

6.1 Overview

Some general management suggestions are provided in this section. They are intended to provide a rough guide for the purposes of preliminary planning constraints.

This assessment is general in scope and does not address specific impacts. It is recommended that additional heritage assessment is undertaken for any development in the LEP sites. The type of assessment will depend on the scale of a development and the approval pathway.

6.2 Coleambally Study Area

There is low heritage potential throughout the Coleambally study area. Existing disturbances are variable but the regional and local archaeological contexts indicate a low likelihood for sites of Aboriginal heritage even where disturbance is low. However, there are some recorded culturally-modified trees nearby to the study area. Any remnant mature vegetation should be inspected for possible cultural modification prior to clearance. Other site types are possible where disturbances are low. A site inspection for stone artefact sites, hearths or possible burials is generally recommended where existing disturbance is low.

6.3 Jerilderie Study Area

It is generally recommended that any remnant mature trees be inspected for cultural modification prior to any development that may impact them. The Jerilderie study area includes LEP sites with moderate and high heritage potential nearby to Billabong Creek and where existing disturbance is low. These sites would likely require a survey to accompany any site-specific assessment. General management suggestions for each site are presented in Table 6-1.

Heritage Potential	LEP Sites	Management Suggestions
Low	2, 5, 6, 7, 12, 13	 Ideally all mature vegetation would be inspected for cultural modification prior to clearance.
Low- Moderate	3,4	 All mature vegetation should be inspected for cultural modification prior to clearance. Further investigation should be undertaken to assess the possibility of subsurface deposits. The culturally-modified tree in LEP Site 4 will require management should there be any proposed impacts to it. It will also require management if it is naturally or accidentally impacted.
Moderate	1, 11	 All mature vegetation should be inspected for cultural modification prior to clearance. A heritage survey should be undertaken to determine the possibility of subsurface deposits.
High / Variable	8, 9, 10	• These LEP sites should be assessed by a heritage professional, including survey with the local Aboriginal community to determine heritage constraints.

Table 6-1: Summary of management suggestions for Jerile	derie
---------------------------------------------------------	-------



6.4 Darlington Point Study Area

It is generally recommended that any remnant mature trees be inspected for cultural modification prior to any development that may impact them. Many of the LEP sites are nearby to the Murrumbidgee River and its tributaries. These sites would likely require a survey to accompany any site-specific assessment depending on existing levels of disturbance. General management suggestions for each site are presented in Table 6-2.

Tuble 6 2. Cultimary of management suggestions for Durington Form			
Heritage Potential	LEP Sites	Management Suggestions	
Low	5, 13, 14, 15	 Ideally all mature vegetation would be inspected for cultural modification prior to clearance. 	
Low- Moderate	1, 3, 4, 7, 9, 11, 12, 17	 All mature vegetation should be inspected for cultural modification prior to clearance. Further investigation should be undertaken to assess the possibility of subsurface deposits for those LEP sites within 200m of the Murrumbidgee River and its tributaries. 	
Moderate / Moderate- High	2, 6, 8, 16	 All mature vegetation should be inspected for cultural modification prior to clearance. The culturally-modified trees in LEP Sites 2, 6 & 16 will require management should there be any proposed impacts to them. They will also require management if it is naturally or accidentally impacted. A heritage survey of these LEP sites should be undertaken prior to any proposed impacts. Site 8 should be further assessed for possible subsurface deposits. 	
High	10	This LEP site should be assessed by a heritage professional, including survey with the local Aboriginal community to determine heritage constraints.	

6.5 General Management Measures

The Due Diligence Code of Practice for the Protection of Aboriginal Objects in New South Wales (DECCW 2010) provides a general guide to determining whether further investigation is required in assessing possible impacts to Aboriginal heritage.

Any proposed impacts to recorded Aboriginal heritage should be managed appropriately. Under Section 86 of the NPW Act, a person must not harm an Aboriginal object or place. However, the Chief Executive may issue an Aboriginal Heritage Impact Permit (AHIP) subject to conditions. State Significant Developments follow a separate approval pathway for impacts to Aboriginal heritage. The specific process would depend on the approval pathway of the development impacting a site or place. Whatever the process, consultation would be required with relevant Aboriginal community stakeholders and with the guidance of a heritage professional.

The Aboriginal Cultural Heritage Consultation Requirements for Proponents 2010 (DECCW 2010) provides a professionally accepted approach to consulting with relevant Aboriginal communities regarding proposed impacts to heritage and heritage assessment. The Aboriginal community should be given the opportunity to comment on the cultural values of a site or place and the proposed methods of assessment or impact.

A heritage professional should be engaged to assess the potential for most developments to impact on known and potential heritage. The *Code of Practice for Archaeological Investigation of Aboriginal Objects in NSW* (NSW OEH 2011a) and the *Guide to Investigating, Assessing and Reporting on Aboriginal Heritage in NSW* (NSW OEH 2011b) provide best-practice approaches to assessing possible and known impacts.



7 References

- AIATSIS. (1996). *Map of indigenous Australia* Retrieved from website: https://aiatsis.gov.au/explore/map-indigenous-australia
- Australia International Council on Monuments and Sites (ICOMOS). (2013). *The Burra Charter: The Australia ICOMOS Charter for Places of Cultural Significance, 2013.* Retrieved from http://australia.icomos.org/publications/charters/. Burwood, Victoria, Australia: Australia ICOMOS.
- Bureau of Meteorology (BoM). (2021). *Climate statistics for Australian locations*. Retrieved from: <u>http://www.bom.gov.au/climate/averages/tables/cw_054120.shtml</u>. Accessed 01 February 2021.
- NGH Environmental Pty Ltd. (2017). *Darlington Point Solar Farm Cultural Heritage* Assessment. Report to ARUP Pty Ltd.
- NGH Environmental Pty Ltd. (2017). *Aboriginal Cultural Heritage Assessment: Avonlie Solar Farm*. Report to RES Pty Limited.
- Martin, S. and Pardoe, C. (2001). *Murrumbidgee Province Aboriginal Cultural Heritage Study*. Repot to NSW National Parks & Wildlife Service and Aboriginal communities of the region.
- NSW Department of Environment, Climate Change & Water (DECCW). (2010). *Aboriginal Cultural Heritage Consultation Requirements for Proponents 2010*. NSW DECCW.
- NSW Office of Environment & Heritage (OEH). (2011a). Code of Practice for Archaeological Investigation of Aboriginal Objects in New South Wales. NSW Office of Environment & Heritage.
- NSW Office of Environment & Heritage (OEH). (2011b). *Guide to investigating, assessing and reporting on Aboriginal cultural heritage in NSW*. NSW Office of Environment & Heritage.
- NSW Office of Environment and Heritage (OEH). (2013). *Riverina Bioregion*. Retrieved from: <u>http://www.environment.nsw.gov.au/bioregions/BrigalowBeltSouthBioregion.htm.</u> <u>Accessed 20July 2020</u>. NSW Office of Environment & Heritage
- OzArk EHM. (2013). Darlington Point Levee Upgrade Aboriginal and Historic Archaeological Assessment. Report to Murrumbidgee Shire Council.
- OzArk EHM. (2014). Uranquinty to Yanco (99F) Transmission Line Upgrade Aboriginal and Non-Aboriginal Archaeological Assessment. Report to TransGrid.
- OzArk EHM. (2015). Euroley Poultry Production Complex Aboriginal Archaeological Assessment. Report to SLR Consulting Australia Pty Limited.



Appendix A: Database search results



AHIMS 5 Kilometer Buffer Search Result - Coleambally

NSW		eb Services (AWS) arch - Site list report						Your Ref/PO Numb Clier	nt Service ID : 57
<u>SiteID</u> 49-4-0063	<u>SiteName</u> Coleambally Golf Club	<u>Datum</u> GDA	Zone Easting 55 397109	<u>Northing</u> 6146245	<u>Context</u> Open site	<u>Site Status</u> Valid	<u>SiteFeatures</u> Modified Tree (Carved or Scarred) :	<u>SiteTypes</u>	<u>Reports</u>
	Contact Gerry Saals	Recorders	Mr.Stephen Joh	inston			Permits		
49-4-0224		GDA	55 395994	6146504	Open site	Valid	Modified Tree (Carved or Scarred) : 1		
	Contact	Recorders		aeological Servic			Permits		
49-4-0225	CO-ST-004	GDA	55 395983	6146433	Open site	Valid	Modified Tree (Carved or Scarred) : 1		
	Contact	Recorders		aeological Servic			Permits		
49-4-0226	CO-ST-005	GDA	55 395982	6146413	Open site	Valid	Modified Tree (Carved or Scarred) : 1		
	Contact	Recorders		aeological Servic			<u>Permits</u>		
49-4-0018		AGD	55 396750	6152350	Open site	Valid	Modified Tree (Carved or Scarred) : -	Scarred Tree	1326
	Contact	Recorders					Permits		
49-4-0020	D B #5;	AGD	55 396900	6152350	Open site	Valid	Modified Tree (Carved or Scarred) : -	Scarred Tree	1326
	Contact	Recorders	George McInty	re			Permits		
49-4-0015	D-B #7;Coleambally;	AGD	55 396650	6152400	Open site	Valid	Modified Tree (Carved or Scarred) : -	Scarred Tree	1326,98206
	<u>Contact</u>	<u>Recorders</u>	Mr.I George,Do	ctor.Susan (left a	hms) Mcintyre-	-Tamwoy	<u>Permits</u>		
with a Bu	nerated by AHIMS Web Service on 25/02/202 ffer of 0 meters. Additional Info : Archaeologi ation is not guaranteed to be free from error omission.	cal assessment for a proposed sudi	vision. Number of	Aboriginal site	s and Aborigin	al objects found is 7			

Murrumbidgee Land Use Plan Aboriginal Cultural Heritage Review



AHIMS 5 Kilometer Buffer Search Result - Jerilderie

									Description
<u>SiteID</u> 55-1-0004	<u>SiteName</u> Billabong Creek;	Datum AGD	Zone <u>Easti</u> 55 38106		<u>Context</u> Open site	<u>Site Status</u> Valid	<u>SiteFeatures</u> Modified Tree (Carved or Scarred) :	<u>SiteTypes</u> Scarred Tree	<u>Reports</u>
	Contact	Recorders	ASRSYS				Permits		
55-1-0005	Billabong Creek;	AGD	55 38106	4 6088464	Open site	Valid	Artefact : -	Open Camp Site	
	<u>Contact</u>	Recorders	ASRSYS				Permits		
55-1-0006	Billabong Creek;	AGD	55 38106	4 6088464	Open site	Valid	Modified Tree (Carved or Scarred) : -	Scarred Tree	
	Contact	Recorders	ASRSYS				Permits		
55-1-0010	Wilson's Rd Scarred Tree;	AGD	55 38002	0 6090510	Open site	Valid	Modified Tree (Carved or Scarred) :	Scarred Tree	
	<u>Contact</u>	Recorders	Harvey John	ston			- <u>Permits</u>		



AHIMS 5 Kilometer Buffer Search Result – Darlington Point

NSW	Office of Environment & Heritage Extensive search - Site lis								: Darlington Point 5kr It Service ID : 56539
<u>SiteID</u> 49-4-0064	<u>SiteName</u> darlington point school	Datum GDA	Zone East 55 4078		<u>Context</u> Open site	<u>Site Status</u> Valid	SiteFeatures Modified Tree (Carved or Scarred) :	<u>SiteTypes</u>	<u>Reports</u> 102867
	Contact Mr.Stephen Johnston	Recorders	Mr.Stepher	Johnston			Permits		
49-4-0215	Willbriggie Modified Tree 2	GDA	55 4035	14 6176600	Open site	Valid	Modified Tree (Carved or Scarred) : -		
	Contact	Recorders	Miss.Angel	a Lewis (nee Seymo	ur),NSW Nationa	al Parks and Wildlife S	ervice - Blackl Permits		
49-4-0216	Willbriggie Modified Tree 1	GDA	55 4034	90 6176584	Open site	Valid	Modified Tree (Carved or Scarred) : -		
	Contact	Recorders	Miss.Angel	a Lewis (nee Seymo	ur),NSW Nation:	al Parks and Wildlife S	ervice - Blackl Permits		
49-4-0017	Possum Tree;Warangesda;	AGD	55 4078	18 6173846	Open site	Valid	Modified Tree (Carved or Scarred) : -	Scarred Tree	1326,102867
	Contact	Recorders					Permits		
49-4-0022	Darlington Point Burial;	AGD	55 4070	00 6176250	Open site	Valid	Burial : -	Burial/s	102867
	Contact	Recorders	Harvey Joh	K. 11. 1997 March			Permits		
49-4-0023	Narrancoolambung Lagoon 1;Willbrigee State Forrest (West);	AGD	55 4074	50 6176680	Open site	Valid	Artefact : -	Isolated Find	102867
	Contact	Recorders		s,Steven Meredith			Permits		
49-4-0024	Narrancoolambung Lagoon 2;Willbriggie State Forrest (west);	AGD	55 4074		Open site	Valid	Modified Tree (Carved or Scarred) : -	Scarred Tree	102867
10 1 0005	Contact	Recorders		s,Steven Meredith	a 1:		Permits		100015
49-4-0025	Narrancoolambung Lagoon 3;Willbrigee State Forrest;	AGD	55 4073		Open site	Valid	Modified Tree (Carved or Scarred) : -	Scarred Tree	102867
	Contact	Recorders	The second se	stranger states and strangers and strangers			Permits		
49-5-0065	Kooba;MSC;	AGD	55 4089	30 6175710	Open site	Valid	Modified Tree (Carved or Scarred) : -	Scarred Tree	
	<u>Contact</u>	Recorders	R Reid,Jess				Permits		
49-5-0076	Kooba 111;	AGD	55 4091	75 6175231	Open site	Valid	Modified Tree (Carved or Scarred) : -	Scarred Tree	102867
	Contact	Recorders					<u>Permits</u>		
49-5-0020	Willbrigee S.F.;Waddi Creek;	AGD	55 4106	65 6172503	Open site	Valid	Modified Tree (Carved or Scarred) : -	Scarred Tree	711,1460,1028 67
	Contact	Recorders	ASRSYS				<u>Permits</u>		

This information is not guaranteed to be free from error omission. Office of Environment and Heritage (NSW) and its employees disclaim liability for any act done or omission made on the information and consequences of such acts or omission.

Page 1 of 8

Murrumbidgee Land Use Plan Aboriginal Cultural Heritage Review





ge Extensive search - Site list report

Your Ref/PO Number : Darlington Point 5km Client Service ID : 565390

SiteID	SiteName	Datum	Zone	Easting	Northing	Context	Site Status	SiteFeatures	SiteTypes	Reports
9-5-0021	Warangesda Mission and Waddi Creek Canoe Trees	GDA	55	409670	6171350	Open site	Valid	Aboriginal Ceremony and Dreaming : -, Modified Tree (Carved or Scarred) : -		1460,102867
	Contact	Recorders	Ray K	elly				Permits		
49-5-0022	Waddi Creek;	AGD	55	410125	6171583	Open site	Valid	Modified Tree (Carved or Scarred) : -	Scarred Tree	1460,102867
	Contact	Recorders	ASRS	YS				<u>Permits</u>		
19-5-0023	Waddi Creek;	AGD		410116	6172497	Open site	Valid	Modified Tree (Carved or Scarred) : -	Scarred Tree	1460,102867
	Contact	<u>Recorders</u>	ASRS					<u>Permits</u>		
19-5-0024	Waddi Aboriginal Oven;	AGD	55	410125	6171583	Open site	Valid	Artefact : -	Open Camp Site	1460,102867
	Contact	Recorders	ASRS	YS				Permits		
49-4-0005	Darlington Pt;Swimming Pool Site;	AGD		408095	6174120	Open site	Valid	Modified Tree (Carved or Scarred) : -	Scarred Tree	737,102867
	Contact	<u>Recorders</u>	R Rei					Permits		
9-4-0006	Benerembah Canoes;T.S.R.;	AGD		406800	6173770	Open site	Valid	Modified Tree (Carved or Scarred) : -	Scarred Tree	737,102867
	Contact	<u>Recorders</u>	R Rei					Permits		
19-4-0007	Whitton Road;T.S.R.;	AGD		411040	6174200	Open site	Valid	Modified Tree (Carved or Scarred) : -	Scarred Tree	102867
	Contact	<u>Recorders</u>		d,Jessie Will				Permits		
19-4-0008	Narrand Street Site;Darlington Point;	AGD		408040	6174100	Open site	Valid	Modified Tree (Carved or Scarred) : -	Scarred Tree	102867
	Contact	<u>Recorders</u>	R Rei					Permits		
19-4-0009	Waddi;Darlington Point;	AGD		406780	6173030	Open site	Valid	Modified Tree (Carved or Scarred) : -	Scarred Tree	102867
	Contact	<u>Recorders</u>	R Rei	1.02010.000		249 NO.		<u>Permits</u>		
9-4-0010	Kooba;M.S.C.;Darlington Point;	AGD	55	408930	6175710	Open site	Valid	Modified Tree (Carved or Scarred) : -	Scarred Tree	102867
	Contact	Recorders	R Rei	d,Jessie Wil	liams			Permits		

This information is not guaranteed to be free from error omission. Office of Environment and Heritage (NSW) and its employees disclaim liability for any act done or omission made on the information and consequences of such acts or omission.

Page 2 of 8





Extensive search - Site list report

Your Ref/PO Number : Darlington Point 5km Client Service ID : 565390

SiteID	SiteName	<u>Datum</u>	Zone	Easting	Northing	<u>Context</u>	Site Status	SiteFeatures	<u>SiteTypes</u>	Reports
49-4-0011	Kooba;Kooba Station;	AGD	55	409030	6175850	Open site	Valid	Modified Tree (Carved or Scarred) : -	Scarred Tree	102867
	Contact	Recorders	R Re	id,Jessie Wil	liams			Permits		
49-5-0064	Witton Road;TSR;	AGD		411040	6174200	Open site	Valid	Modified Tree (Carved or Scarred) : -	Scarred Tree	102867
	Contact	Recorders	R Re	id,Jessie Wil	liams			Permits		
49-4-0068	Darlington Point STP-2	GDA		407378	6173544	Open site	Valid	Modified Tree (Carved or Scarred) : 1		
	Contact	Recorders	0zAi	rk Environm	ental and Herit	tage Management	,Miss.Erica Weston	Permits 199		
49-5-0104	Darlington Point STP-3	GDA	55	408452	6174414	Open site	Valid	Modified Tree (Carved or Scarred) : 1		
	Contact	Recorders	0zAi	rk Environm	ental and Herit	tage Management	,Miss.Erica Weston	Permits		
49-4-0067	Darlington Point STP-1	GDA		407334	6173609	Open site	Valid	Modified Tree (Carved or Scarred) : 1		
	Contact	Recorders	0zAi	rk Environm	ental and Herit	tage Management	,Miss.Erica Weston	Permits 1997		
49-4-0066	DARLING POINT STP - 1 similar to 49-4-0067	GDA	55	407334	6173609	Open site	Deleted	Modified Tree (Carved or Scarred) : 1		
	Contact	Recorders	0zAi	rk Environm	ental and Herit	tage Management		Permits		
49-4-0112	DPSub ST11	GDA	55	406927	6173548	Open site	Valid	Modified Tree (Carved or Scarred) : -		
	Contact	<u>Recorders</u>	Miss	Jennifer Bei	tolani			Permits		
49-4-0113	DPCOS ST13	GDA	55	407323	6173446	Open site	Valid	Modified Tree (Carved or Scarred) : -		
	Contact	Recorders	Miss	Jennifer Ber	tolani			Permits		
49-4-0114	DPCOS ST12	GDA	55	407337	6173505	Open site	Valid	Modified Tree (Carved or Scarred) : -		
	<u>Contact</u>	<u>Recorders</u>	Miss	Jennifer Ber	tolani			Permits		
49-4-0115	DPCOS ST11	GDA	55	407076	6174462	Open site	Valid	Modified Tree (Carved or Scarred) : -		
	Contact	Recorders	Miss	.Jennifer Bei	tolani			Permits		

This information is not guaranteed to be free from error omission. Office of Environment and Heritage (NSW) and its employees disclaim liability for any act done or omission made on the information and consequences of such acts or omission.

Page 3 of 8



Extensive search - Site list report

Your Ref/PO Number : Darlington Point 5km Client Service ID : 565390

iteID	<u>SiteName</u>	Datum	Zone	Easting	Northing	<u>Context</u>	Site Status	<u>SiteFeatures</u>	SiteTypes	Reports
9-4-0116	DPCOS ST10	GDA	55 4	07043	6174467	Open site	Valid	Modified Tree (Carved or Scarred) : -		
	Contact	Recorders	Miss.le	nnifer Ber	tolani			Permits		
49-4-0117	DPCOS ST9	GDA		07048	6174504	Open site	Valid	Modified Tree (Carved or Scarred) : -		
	Contact	Recorders	Miss.Je	ennifer Ber	tolani			Permits		
49-4-0118	DPCOS ST8	GDA		07039	6174489	Open site	Valid	Modified Tree (Carved or Scarred) : -		
	<u>Contact</u>	Recorders		ennifer Ber	tolani			Permits []		
49-4-0119	DPCOS ST7	GDA		07028	6174485	Open site	Valid	Modified Tree (Carved or Scarred) : -		
	Contact	Recorders		ennifer Ber		17297	22001000000	Permits [Variable]		
49-4-0120	DPSub ST10	GDA		106924	6173491	Open site	Valid	Modified Tree (Carved or Scarred) : -		
	Contact	Recorders		ennifer Ber				Permits		
49-4-0121	DPSub ST1	GDA	55 4	06941	6173513	Open site	Valid	Modified Tree (Carved or Scarred) : -		
	<u>Contact</u>	Recorders	Miss.Je	ennifer Ber	tolani			Permits		
49-4-0122	DPSub ST8	GDA	55 4	07011	6173511	Open site	Valid	Modified Tree (Carved or Scarred) : -		
	<u>Contact</u>	Recorders	Miss.Je	ennifer Ber	tolani			<u>Permits</u>		
49-4-0123	DPSub ST7	GDA	55 4	06989	6173509	Open site	Valid	Modified Tree (Carved or Scarred) : -		
	Contact	Recorders	Miss.Je	nnifer Ber	tolani			Permits		
49-4-0124	DPSub ST6	GDA	55 4	07002	6173485	Open site	Valid	Modified Tree (Carved or Scarred) : -		
	Contact	Recorders	Miss.Je	nnifer Ber	tolani			Permits		
49-4-0125	DPSub ST5	GDA	55 4	06993	6173497	Open site	Valid	Modified Tree (Carved or Scarred) : -		
	<u>Contact</u>	Recorders	Miss.Je	ennifer Ber	tolani			Permits		

This information is not guaranteed to be free from error omission. Office of Environment and Heritage (NSW) and its employees disclaim liability for any act done or omission made on the information and consequences of such acts or omission.

Page 4 of 8



ge Extensive search - Site list report

Your Ref/PO Number : Darlington Point 5km Client Service ID : 565390

SiteID	SiteName	Datum	Zone	Easting	Northing	Context	Site Status	SiteFeatures	SiteTypes	Reports
9-4-0126	DPSub ST4	GDA	55	407015	6173613	Open site	Valid	Modified Tree (Carved or Scarred) :		
	Contact	Recorders	Miss	Jennifer Be	rtolani			- Permits		
49-4-0127	DPSub ST3	GDA		406837	6173609	Open site	Valid	Modified Tree		
19 1 0127	01000010	351	00	100007	01/0007	opensite	Fund	(Carved or Scarred) :		
	<u>Contact</u>	Recorders		Jennifer Be	rtolani			Permits [Variable]		
49-4-0128	DPSub ST2	GDA		406659	6173584	Open site	Valid	Modified Tree (Carved or Scarred) : -		
	<u>Contact</u>	Recorders	Miss	Jennifer Be	rtolani			Permits [Variable]		
49-4-0129	DPSub ST26	GDA		406634	6173607	Open site	Valid	Modified Tree (Carved or Scarred) : -		
	<u>Contact</u>	Recorders		Jennifer Be				Permits		
49-4-0098	DPSub ST25	GDA		406884	6173514	Open site	Valid	Modified Tree (Carved or Scarred) : -		
	Contact	Recorders		Jennifer Be				Permits		
49-4-0099	SPSub ST24	GDA	55	406944	6173366	Open site	Valid	Modified Tree (Carved or Scarred) : -		
	<u>Contact</u>	Recorders	Miss	Jennifer Be	rtolani			<u>Permits</u>		
49-4-0100	DPSub ST23	GDA	55	406940	6173323	Open site	Valid	Modified Tree (Carved or Scarred) : -		
	<u>Contact</u>	Recorders		Jennifer Be	rtolani			Permits		
49-4-0101	DPSub ST22	GDA	55	406872	6173321	Open site	Valid	Modified Tree (Carved or Scarred) : -		
	<u>Contact</u>	Recorders	Miss	Jennifer Be	rtolani			Permits		
49-4-0102	DPSub ST21	GDA	55	406863	6173308	Open site	Valid	Modified Tree (Carved or Scarred) : -		
	<u>Contact</u>	Recorders	Miss	Jennifer Be	rtolani			<u>Permits</u>		
49-4-0103	DPSub ST20	GDA	55	406884	6173284	Open site	Valid	Modified Tree (Carved or Scarred) : -		
	Contact	Recorders	Miss	Jennifer Be	rtolani			<u>Permits</u>		

acts or omission.

Page 5 of 8



Extensive search - Site list report

Your Ref/PO Number : Darlington Point 5km Client Service ID : 565390

SiteID	SiteName	Datum	Zone	Easting	Northing	Context	Site Status	SiteFeatures	SiteTypes	Reports
19-4-0104	DPSub ST19	GDA	55	406855	6173267	Open site	Valid	Modified Tree (Carved or Scarred) : -		
	Contact	Recorders	Miss	Jennifer Be	rtolani			Permits		
49-4-0105	DPSub ST18	GDA		406833	6173260	Open site	Valid	Modified Tree (Carved or Scarred) : -		
	Contact	Recorders	Miss	Jennifer Be	rtolani			Permits		
49-4-0106	DPSub ST17	GDA	55	406730	6173311	Open site	Valid	Modified Tree (Carved or Scarred) : -		
	Contact	Recorders		Jennifer Be				Permits		
49-4-0107	DPSub ST16	GDA	55	406740	6173391	Open site	Valid	Modified Tree (Carved or Scarred) : -		
	Contact	Recorders	Miss	Jennifer Be	rtolani			Permits		
49-4-0108	DPSub ST15	GDA	55	406672	6173461	Open site	Valid	Modified Tree (Carved or Scarred) : -		
	Contact	Recorders	Miss	Jennifer Be	rtolani			Permits		
49-4-0109	DPSub ST14	GDA	55	406653	6173537	Open site	Valid	Modified Tree (Carved or Scarred) : -		
	Contact	Recorders	Miss	Jennifer Be	rtolani			Permits		
49-4-0110	DPSub ST13	GDA	55	406769	6173505	Open site	Valid	Modified Tree (Carved or Scarred) : -		
	Contact	Recorders	Miss	Jennifer Be	rtolani			Permits		
49-4-0111	DPSub ST12	GDA	55	406938	6173542	Open site	Valid	Modified Tree (Carved or Scarred) : -		
	Contact	<u>Recorders</u>		Jennifer Be	rtolani			Permits		
49-5-0019	Old Warangesda Mission	GDA		409670	6171350	Open site	Valid	Habitation Structure	Bora/Ceremonial,C arved Tree	1460,102867
40 4 0060	Contact DPCOS IF01	<u>Recorders</u> GDA			age Commission	V.82	Valid	<u>Permits</u>		
49-4-0069				406582	6174337	Open site	Valid	Artefact : -		
10 1 005-	Contact	Recorders		Jennifer Be				Permits		
49-4-0070	DPCOS-ST1	GDA	55	407222	6174681	Open site	Valid	Modified Tree (Carved or Scarred) : -		

This information is not guaranteed to be free from error omission. Office of Environment and Heritage (NSW) and its employees disclaim liability for any act done or omission made on the information and consequences of such acts or omission.

Page 6 of 8



Extensive search - Site list report

Your Ref/PO Number : Darlington Point 5km Client Service ID : 565390

SiteID	SiteName	Datum	Zone	Easting	Northing	Context	Site Status	SiteFeatures	SiteTypes	Reports
	<u>Contact</u>	Recorders	Miss.	Jennifer Be	rtolani			Permits		
49-4-0071	DPCOS ST4	GDA	55	407051	6174399	Open site	Valid	Modified Tree (Carved or Scarred) : -		
	Contact	Recorders	Miss.	Jennifer Be	rtolani			Permits [Variable]		
49-4-0072	DPCOS-OS1 with PAD	GDA	55	406503	6174337	Open site	Valid	Artefact : -, Hearth : -, Shell : -		
	<u>Contact</u>	Recorders	Miss.	Jennifer Be	rtolani			Permits		
49-4-0073	DPCOS ST2	GDA	55	407124	6174516	Open site	Valid	Modified Tree (Carved or Scarred) : -		
	Contact	Recorders	Miss.	Jennifer Be	rtolani			Permits 1997		
49-4-0074	DPCOS ST5	GDA		406968	6174369	Open site	Valid	Modified Tree (Carved or Scarred) : -		
	Contact	Recorders		Jennifer Be				Permits 199		
49-4-0075	Darlington Point Common 1	GDA	55	407200	6175166	Open site	Valid	Modified Tree (Carved or Scarred) : -		
	Contact	Recorders	Griffi	th Local Ab	original Land (Council,Mr.Mick I	alor,Mr.Mick Lalor,E	nvironment P1 Permits		
49-4-0076	Darlington Point Common	GDA	55	407232	6175224	Open site	Valid	Modified Tree (Carved or Scarred) : -		
	<u>Contact</u>	Recorders	Griffi	th Local Ab	original Land (Council		Permits		
49-4-0078	Uri Park 2	GDA	55	403378	6173555	Open site	Valid	Modified Tree (Carved or Scarred) :		
	Contact	Recorders	Griffi	th Local Ab	original Land (Council		Permits		
49-4-0080	Crown Land Darilington Point 1	GDA	202000	407337	6173507	Open site	Valid	Modified Tree (Carved or Scarred) :		
	Contact	Recorders	Griffi	th Local Ab	original Land (Council		Permits		
49-4-0081	UriCrown Land Darlington Point 2	GDA	55	407320	6173313	Open site	Valid	Modified Tree (Carved or Scarred) : -		
	Contact	Recorders	Griffi	th Local Ab	original Land (Council		Permits		
49-4-0082	Darlington Point Golf Coures 1	GDA	55	407398	6173364	Open site	Valid	Modified Tree (Carved or Scarred) :		
	Contact	Recorders	Griffi	th Local Ab	original Land (Council		- <u>Permits</u>		



NSW	Office of Environment & Heritage
-----	----------------------------------------

AHIMS Web Services (AWS) Extensive search - Site list report

Your Ref/PO Number : Darlington Point 5km Client Service ID : 565390

SiteID SiteName Datum **SiteFeatures** SiteTypes Zone Easting Northing Context Site Status Reports 49-4-0083 Darlington Point Golf Coures 2 GDA 55 407439 6173392 Open site Valid Modified Tree (Carved or Scarred): Contact Recorders Griffith Local Aboriginal Land Council Permits 49-4-0084 Darlington Point Golf Coures 3 GDA 55 407470 6173365 Open site Valid Modified Tree (Carved or Scarred): Contact Recorders Griffith Local Aboriginal Land Council Permits 49-4-0085 Darlington Point Golf Coures 4 55 407539 6173351 Open site Valid Modified Tree GDA (Carved or Scarred): Contact Recorders Griffith Local Aboriginal Land Council Permits 49-4-0131 DPCOS ST6 GDA 55 407045 6173303 Open site Valid Modified Tree (Carved or Scarred): Contact Recorders OzArk Environmental and Heritage Management, Miss. Jennifer Bertolani Permits 4208,4214 49-4-0227 Restriction applied. Please contact Valid Open site ahims@environment.nsw.gov.au. Mr.Warren Taggart Recorders Mr.Troy Hitchon Permits Contact Report generated by AHIMS Web Service on 03/02/2021 for Nicholas James Harrop for the following area at Datum :GDA, Zone : 55, Eastings : 403000 - 413000, Northings : 6169000 - 6179000 with a Buffer of O meters. Additional Info: To inform the Aboriginal archaeological constraints for the rezoning of Darlington Point.. Number of Aboriginal sites and Aboriginal objects found is 77 This information is not guaranteed to be free from error omission. Office of Environment and Heritage (NSW) and its employees disclaim liability for any act done or omission made on the information and consequences of such Page 8 of 8 acts or omission.

